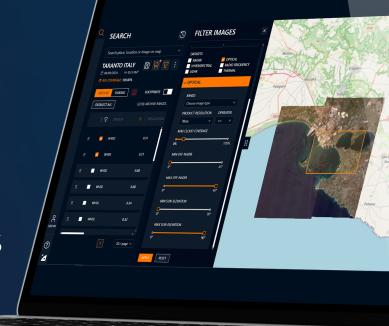
MEUSI

ATOM

DIRECT SATELLITE
TASKING IN 60 SECONDS
VIA WEB OR API



WHAT IS ATOM?

- Advanced platform for direct tasking, archive ordering and project management
- Granular control over search filters, product parameters and tasking settings
- Real-time, accurate feasibility studies
- NOT just another aggregator web app





ADVANCED ORDER MANAGEMENT FOR USERS & RESELLERS



TOTAL CONTROL

YOUR IMAGE, YOUR CHOICE

ARCHIVE TASK

Sensors
Spectral Bands
GSD
AOI Coverage
ONA & Sun Elevation
And more...

TASKING PARAMETERS

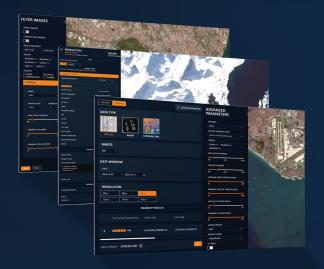
Cloud Coverage Sensors ONA, Target Azimuth Collection Window Priority & Scheme And more...

PRODUCTION PARAMETERS

Product Type
Resolution
Bit Depth
DRA & Acomp
Licensing & End Users
And more...



LIVE FEASIBILITY



This is more than just a simple display of satellite access. Our Live Feasibility technology analyzes 75+ key factors to deliver real-time, highly accurate predictions.

Reliable data, faster decisions – No other tasking platform on the market offers such a comprehensive and precise feasibility analysis.



WEATHER FACTOR



RISK FACTOR



ORDER CONFLICTS



ORBITAL MECHANICS

KEY FEATURES

WHY CHOOSE ATOM

Automated Monitoring & Scheduling

Flexible Payment Solutions

Advance User and Admin Controls

Customizable Production & Delivery

Project & Workflow Managment

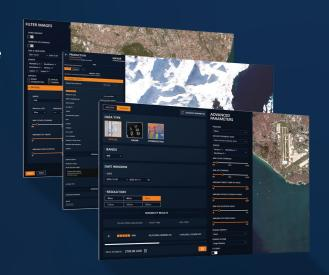
Future-Ready Data integrations



LIVE FEASIBILITY

This is more than just a simple display of satellite access. Our Live Feasibility technology analyzes 75+ key factors—from weather modeling to orbital geometry—to deliver real-time, highly accurate predictions.

Reliable data, faster decisions – No other tasking platform on the market offers such a comprehensive and precise feasibility analysis.



KEY FEATURES

WHY CHOOSE ATOM

Automated Monitoring & Scheduling

The ability to schedule image collection at set intervals within a defined date range

Flexible Payment Solutions

Direct online payment, invoicing, or pre-paid credits

Advance User and Admin Controls

They can be tailored to different organizational structures.

Customizable Production & Delivery

The parameters can be customized to fit contractual term.

Project & Workflow Managment

Projects, folders, alerts and order management tools to fit various use cases

Future-Ready Data integrations

Future integration of other datasets (Umbra, Pixxel, etc).

ATOM VS TARA

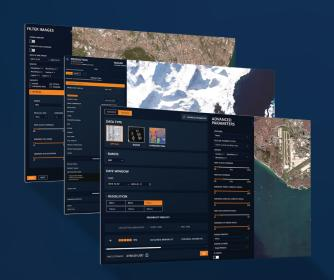
TARA is the API that customers can use to integrate the service into their own applications, while ATOM is the actual web app that can be accessed via web.



LIVE FEASIBILITY

This is more than just a simple display of satellite access. Our Live Feasibility technology analyzes 75+ key factors to deliver real-time, highly accurate predictions.

Reliable data, faster decisions – No other tasking platform on the market offers such a comprehensive and precise feasibility analysis.









Flexible Payment Solutions

WHY CHOOSE ATOM

Advance User and Admin Controls

Customizable Production & Delivery

Project & Workflow Managment

Future-Ready Data integrations

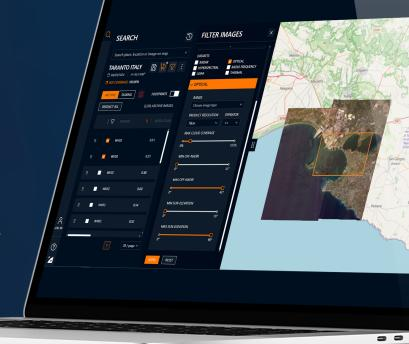
European Space Imaging GmbH Arnulfstrasse 199, 80634 Munich Germany +49 89 130 1420 / info@euspaceimaging.com

Scan the QR code to get dvcudhncjdxicsxolkc, xbzsjucnoslnclsdmkdxsmc

MEUSI

ATOM

DIRECT SATELLITE
TASKING IN 60 SECONDS
VIA WEB OR API



WHAT IS ATOM?

- Advanced platform for direct tasking, archive ordering and project management
- Granular control over search filters, product parameters and tasking settings
- Real-time, accurate feasibility studies
- NOT just another aggregator web app







TOTAL CONTROL

YOUR IMAGE, YOUR CHOICE

SEARCH FILTERS

Sensors
Spectral Bands
GSD
AOI Coverage
ONA & Sun Elevation
And more...

CUSTOM TASKING

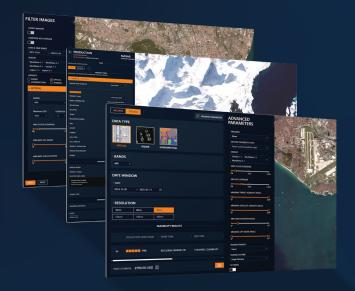
Cloud Coverage Sensors ONA, Target Azimuth Collection Window Priority & Scheme And more...

PRODUCTION PARAMETERS

Product Type
Resolution
Bit Depth
DRA & Acomp
Licensing & End Users
And more...



LIVE FEASIBILITY ANALYSIS



Reliable data, faster decisions – No other satellite tasking platform offers such a comprehensive and precise feasibility analysis.

More than a simple display of physical satellite access, the patented EUSI Live Feasibility Tool analyzes **75+ factors** including:



WEATHER FACTOR



RISK FACTOR





ORBITAL MECHANICS

Flexible Payment Solutions

WHY CHOOSE ATOM?

Advance User and Admin Controls

Customizable Production & Delivery

Project & Workflow Managment Future-Ready Data integrations

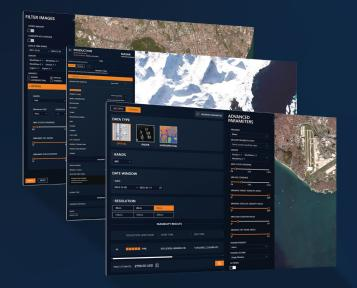
European Space Imaging GmbH Arnulfstrasse 199, 80634 Munich Germany +49 89 130 1420 / info@euspaceimaging.com

Scan the QR code to get more information, important links and free sample products.





LIVE FEASIBILITY ANALYSIS



Reliable data, faster decisions – No other satellite tasking platform offers such a comprehensive and precise feasibility analysis.

More than a simple display of physical satellite access, the patented EUSI Live Feasibility Tool analyses **75+ factors** including:



WEATHER FACTOR



RISK FACTOR





ORBITAL MECHANICS

Flexible Payment Solutions

WHY CHOOSE ATOM?

Advanced User and Admin Controls

Customisable Production & Delivery

Project & Workflow Management Future-Ready Data Integrations

European Space Imaging GmbH Arnulfstrasse 199, 80634 Munich Germany +49 89 130 1420 / info@euspaceimaging.com

Scan the QR code to get more information, important links and free sample products.

